

Revised: 7/28/2015

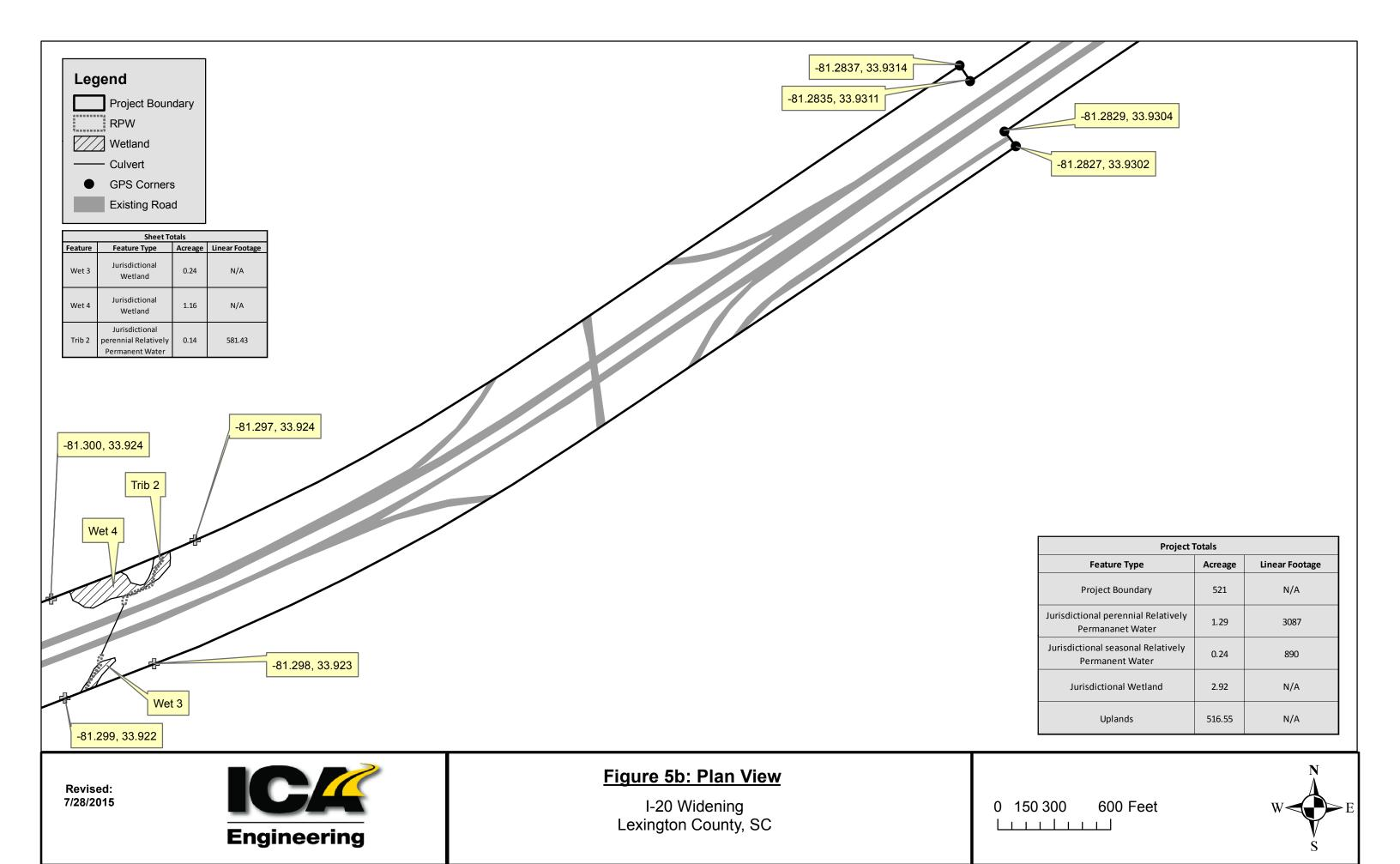


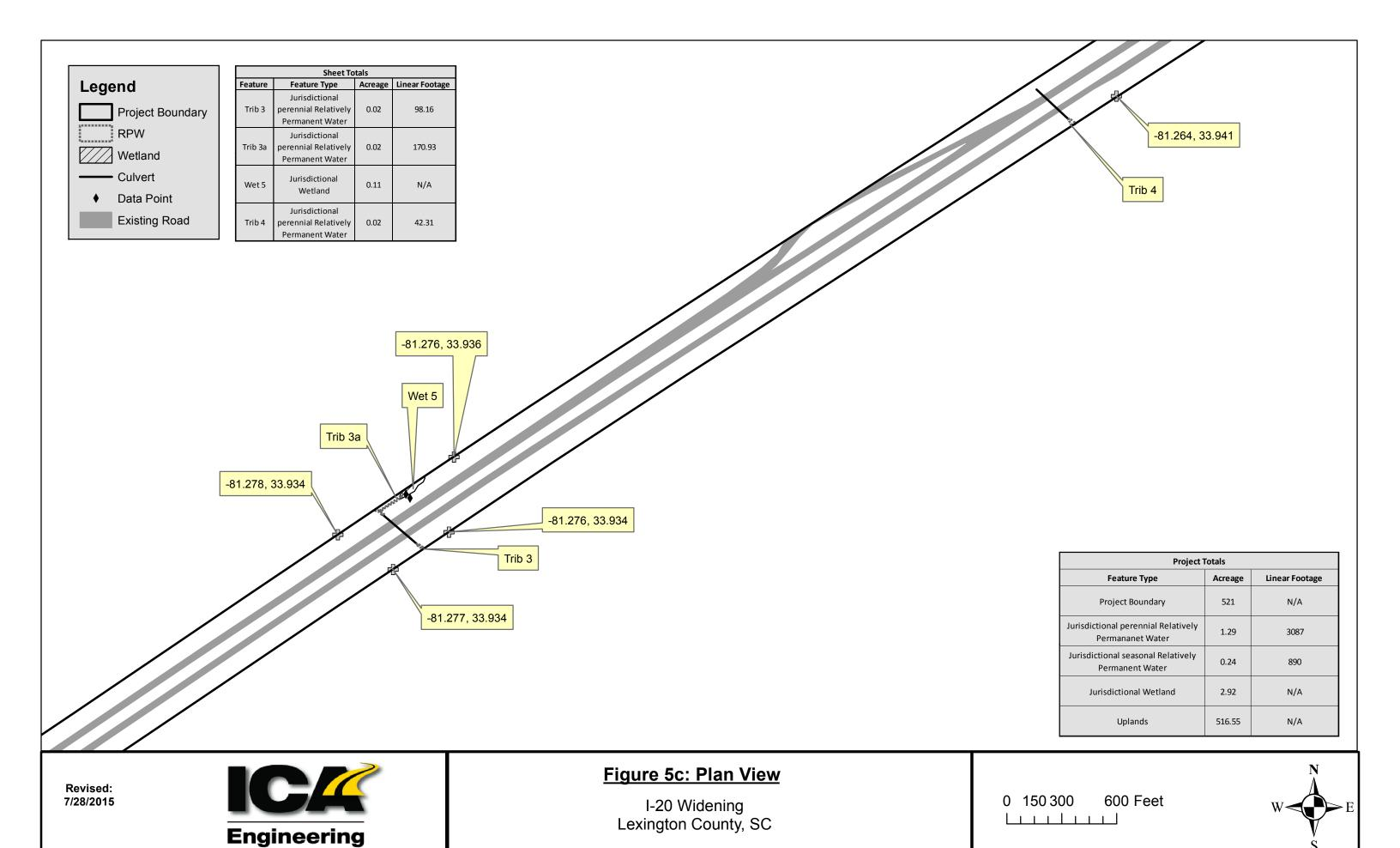
Figure 5a: Plan View

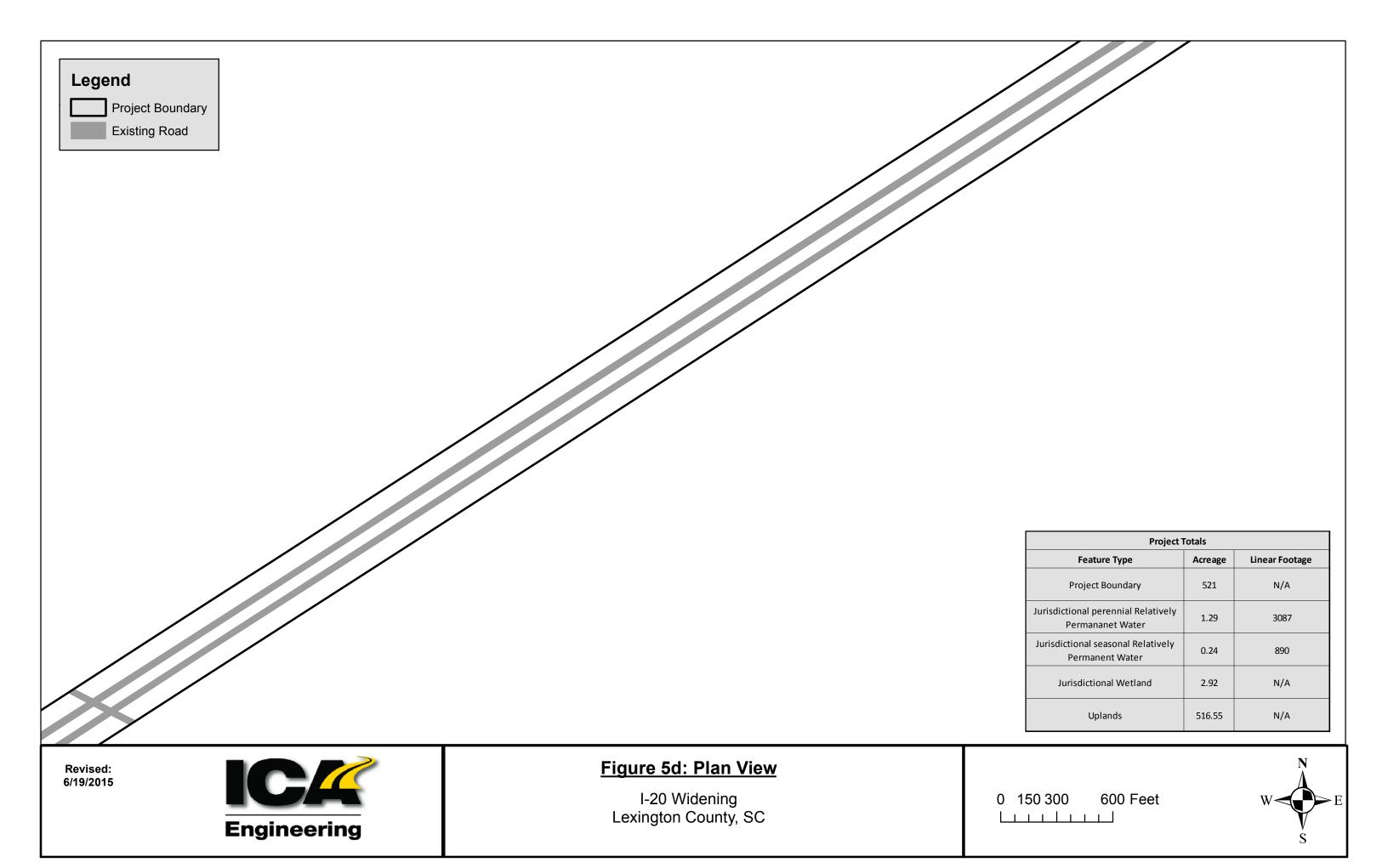
I-20 Widening Lexington County, SC

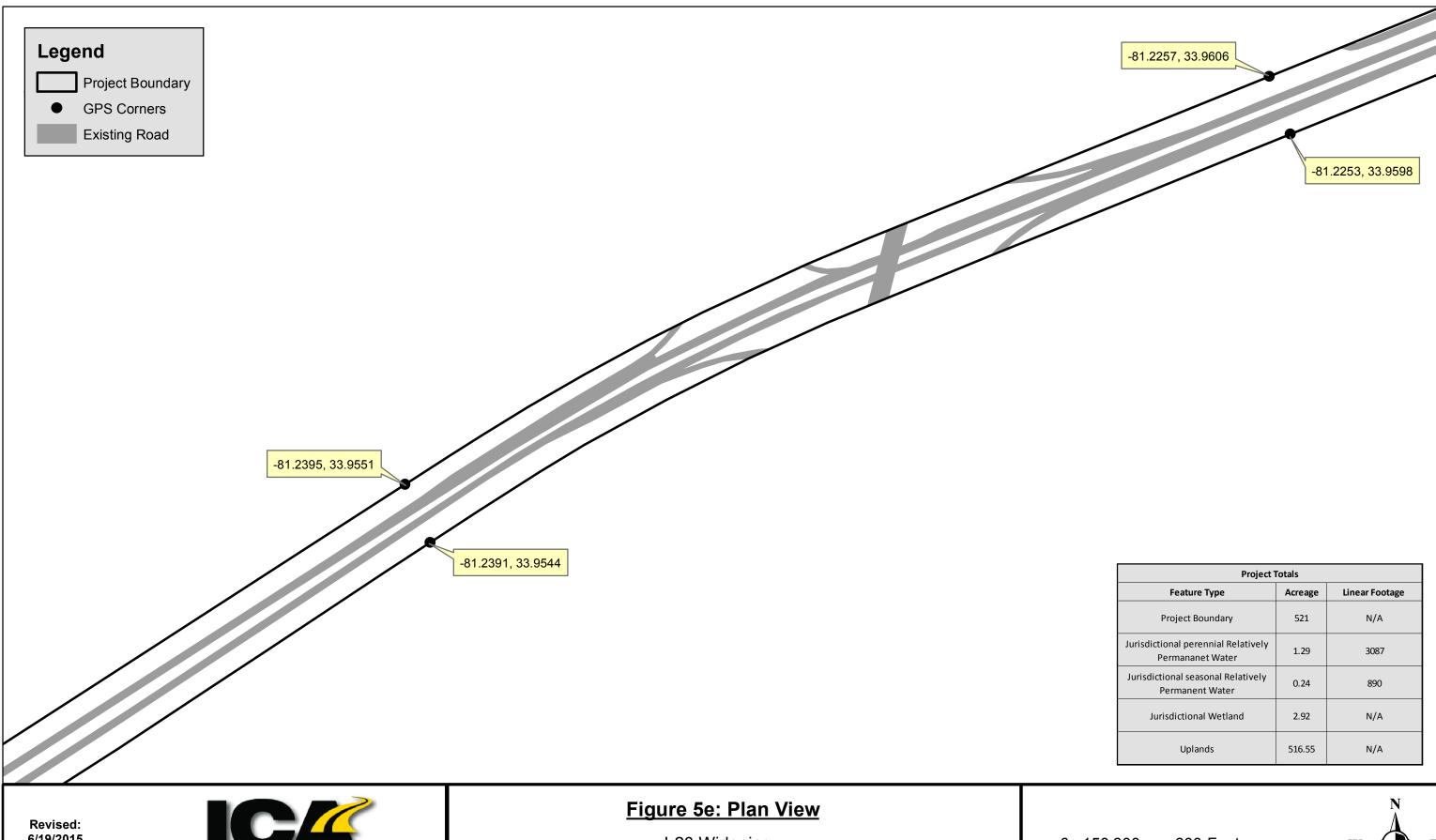
0 150 300 600 Feet











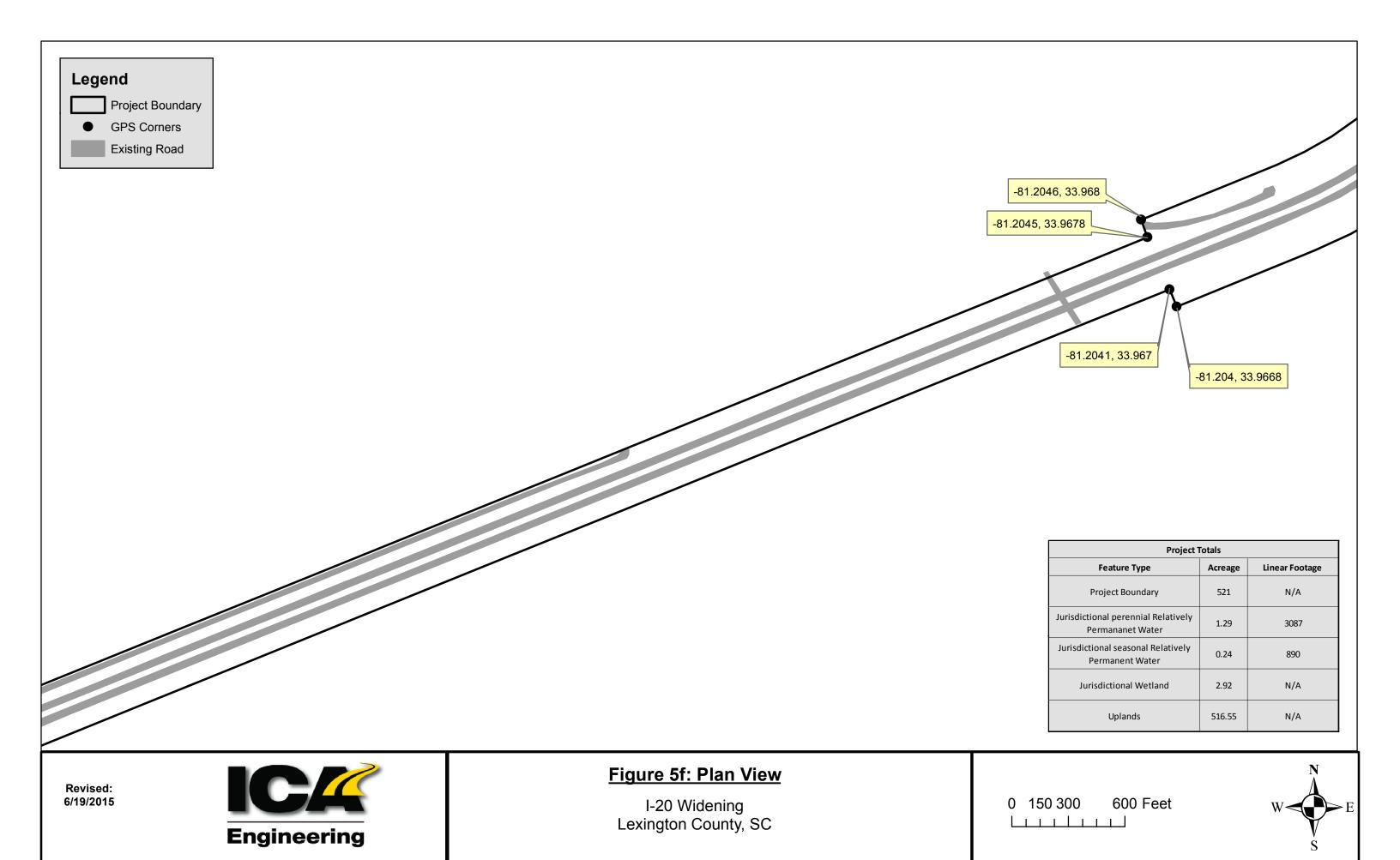
6/19/2015

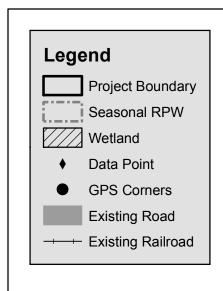


I-20 Widening Lexington County, SC

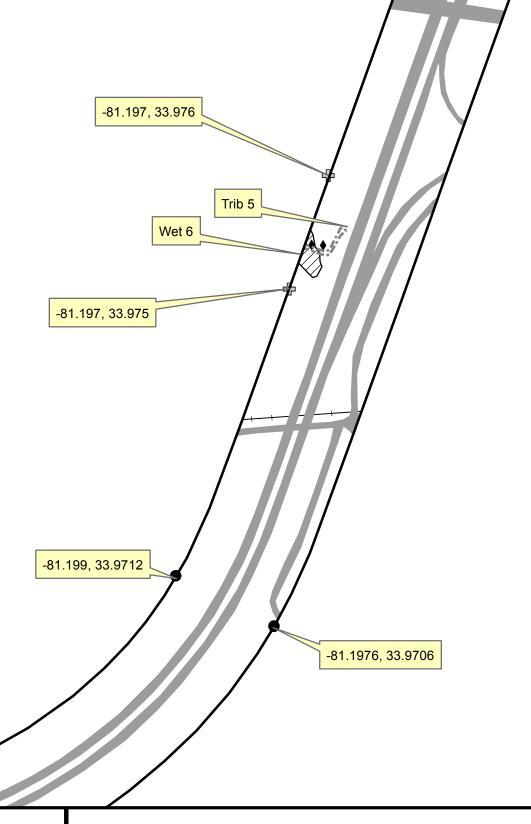
0 150 300 600 Feet







Sheet Totals					
Feature	Feature Type	Acreage	Linear Footage		
Wet 6	Jurisdictional Wetland	0.28	N/A		
Trib 5	Jurisdictional seasonal Relatively Permanent Water	0.09	251.62		



Project Totals					
Feature Type	Acreage	Linear Footage			
Project Boundary	521	N/A			
Jurisdictional perennial Relatively Permananet Water	1.29	3087			
Jurisdictional seasonal Relatively Permanent Water	0.24	890			
Jurisdictional Wetland	2.92	N/A			
Uplands	516.55	N/A			

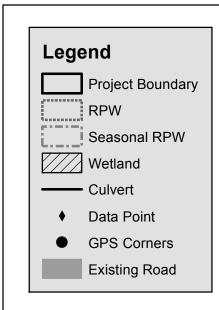
Revised: 7/23/2015



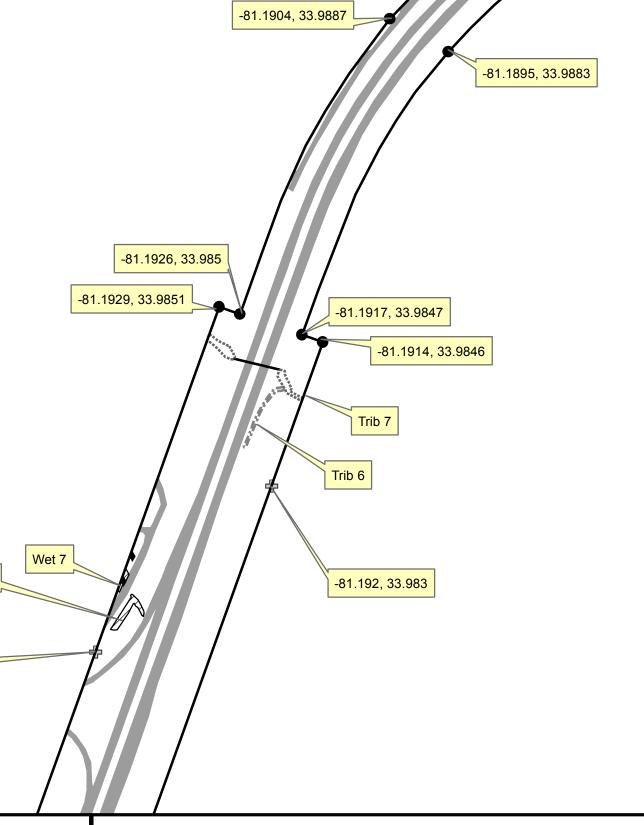
Figure 5g: Plan View

I-20 Widening Lexington County, SC 0 150 300 600 Feet





Sheet Totals				
Feature	Feature Type	Acreage	Linear Footage	
Wet 7a	Jurisdictional Wetland	0.14	N/A	
Wet 7	Jurisdictional Wetland	0.04	N/A	
Trib 6	Jurisdictional seasonal Relativley Permanent Water	0.08	336.34	
Trib 7	Jurisdictional perennial Relatively Permanent Water	0.21	339.5	



Project Totals				
Feature Type	Acreage	Linear Footage		
Project Boundary	521	N/A		
Jurisdictional perennial Relatively Permananet Water	1.29	3087		
Jurisdictional seasonal Relatively Permanent Water	0.24	890		
Jurisdictional Wetland	2.92	N/A		
Uplands	516.55	N/A		

Revised: 7/28/2015



-81.195, 33.981

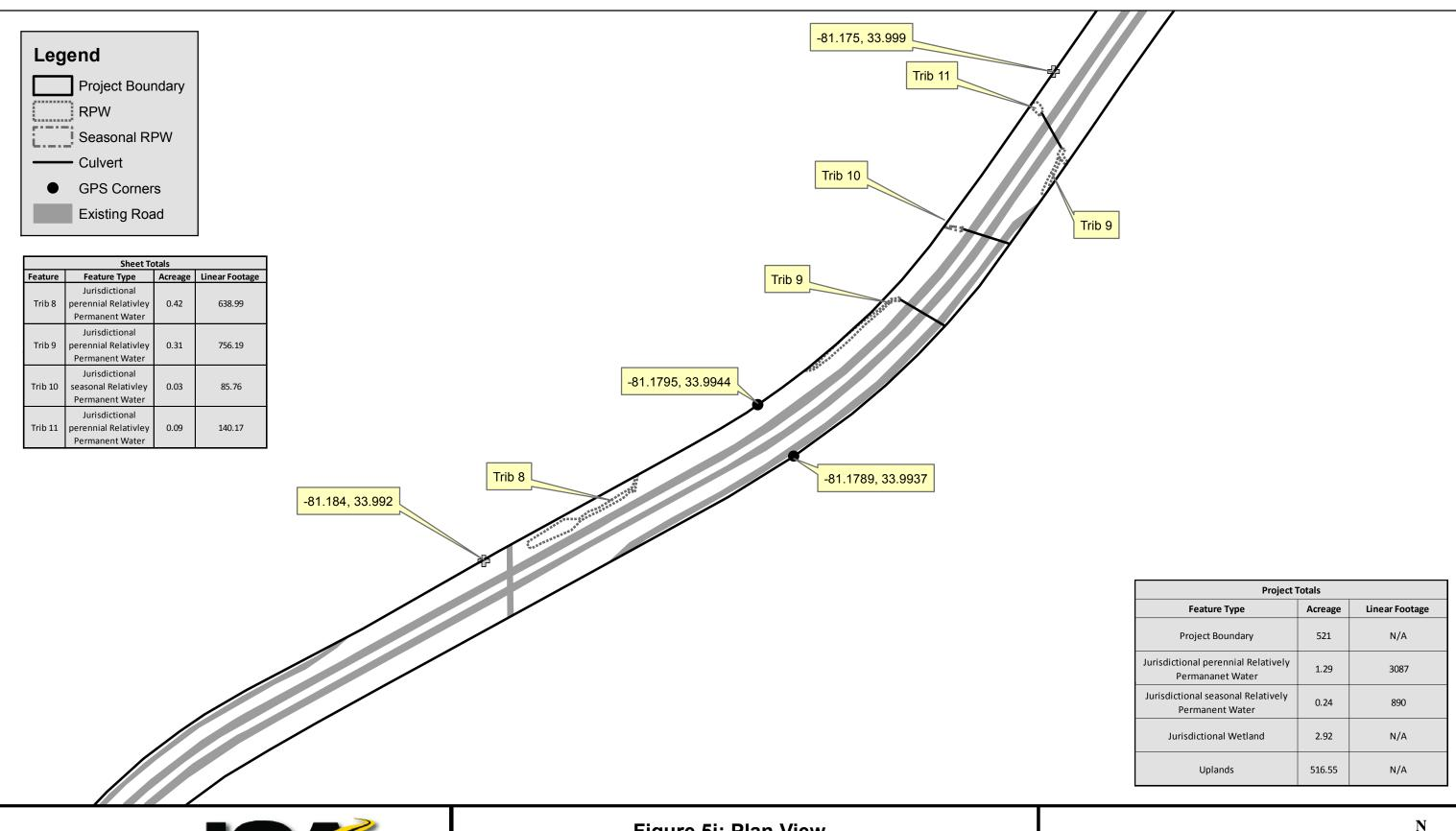
Wet 7a

Figure 5h: Plan View

I-20 Widening Lexington County, SC

0 150 300 600 Feet





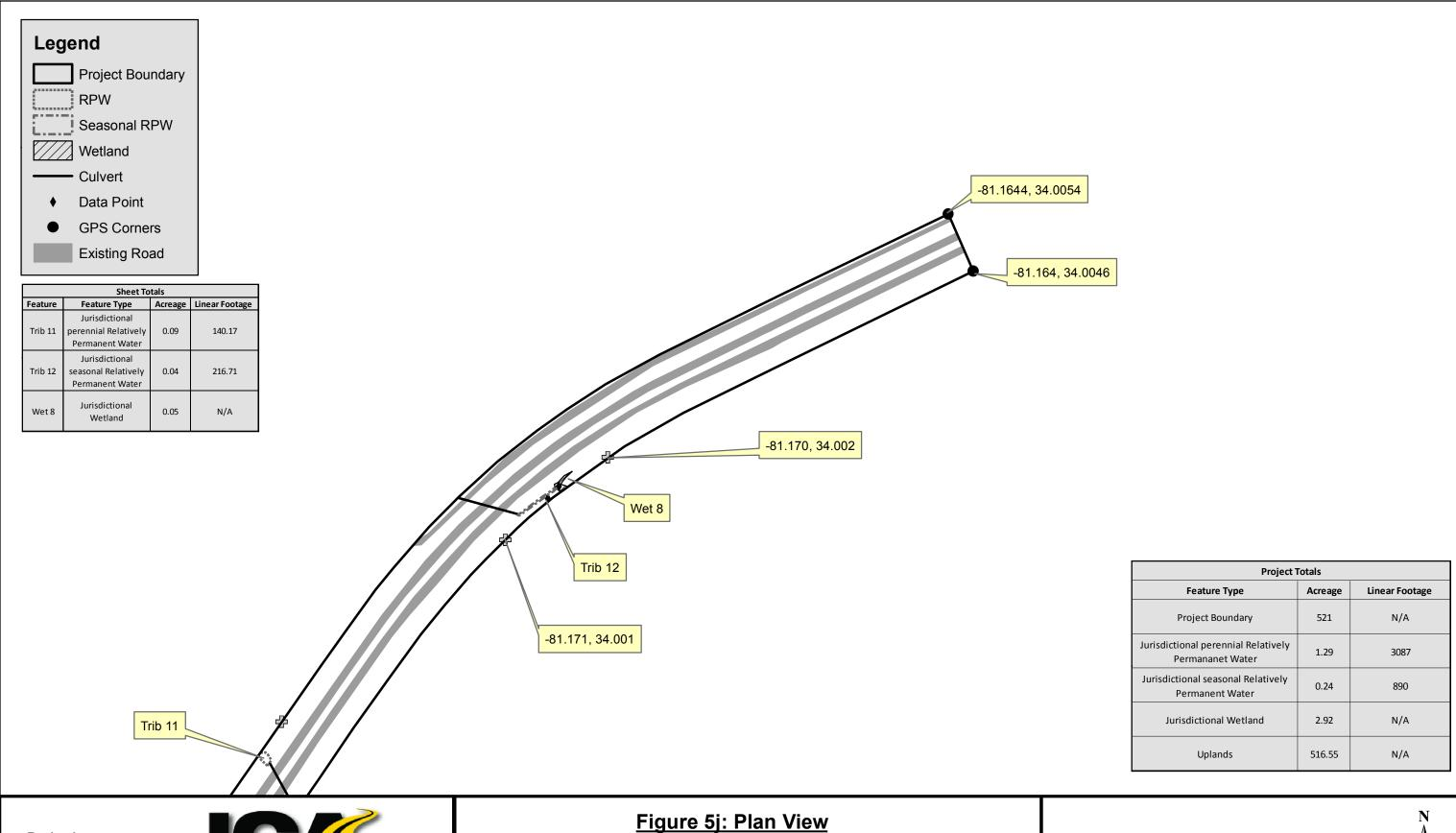
Revised: 6/19/2015



Figure 5i: Plan View

I-20 Widening Lexington County, SC 0 150 300 600 Feet





Revised: 7/28/2015



I-20 Widening Lexington County, SC 0 150 300 600 Feet

